

SITE ANALYSIS TOTAL SITE AREA 2795 m² EXISTING DWELLING 341.6 m² OTHER AREAS 1091.94 m² TOTAL EXISTING IMPERVIOUS AREA 1433.54 m² TOTAL AREA OF PROPOSED 88.46 m² TOTAL NEW IMPERVIOUS AREA 88.46 m² TOTAL PROPOSED IMPERVIOUS AREA (54.45%) 1522 m² TOTAL PROPOSED LANDSCAPE AREA (45.55%) 1273 m²

NOTE: NO EXCAVATION OR SEDIMENT CONTROL MEASURES REQUIRED

Copyright © Drawing remains the property of ATS AWNINGS Pty Ltd and may not be reproduced without prior consent. DO NOT SCALE from Drawing . All dimensions are in millimeters and are to be verifed onsite prior to construction.

DATE	AMENDMENT	ISSUE	PROPOSED AWNING		FC	FOR STEPPING STONES CHILDRENS LEARNING CENTRE			
			AT SITE ADDRESS 207 BENNETT ROAD, ST CLAIR, NSW 2759						
			DRAWING SITE	E PLAN/ SITE ANAL	PLAN/ SITE ANALYSIS		DP 1218755		
Set ID: 91361	88		DATE 03.04.2020	SCALE 1:200	PEOJECT No. 00735	DRAWING No. 00735-01	SHEET No. 10F 3		



ATS AWNINGS

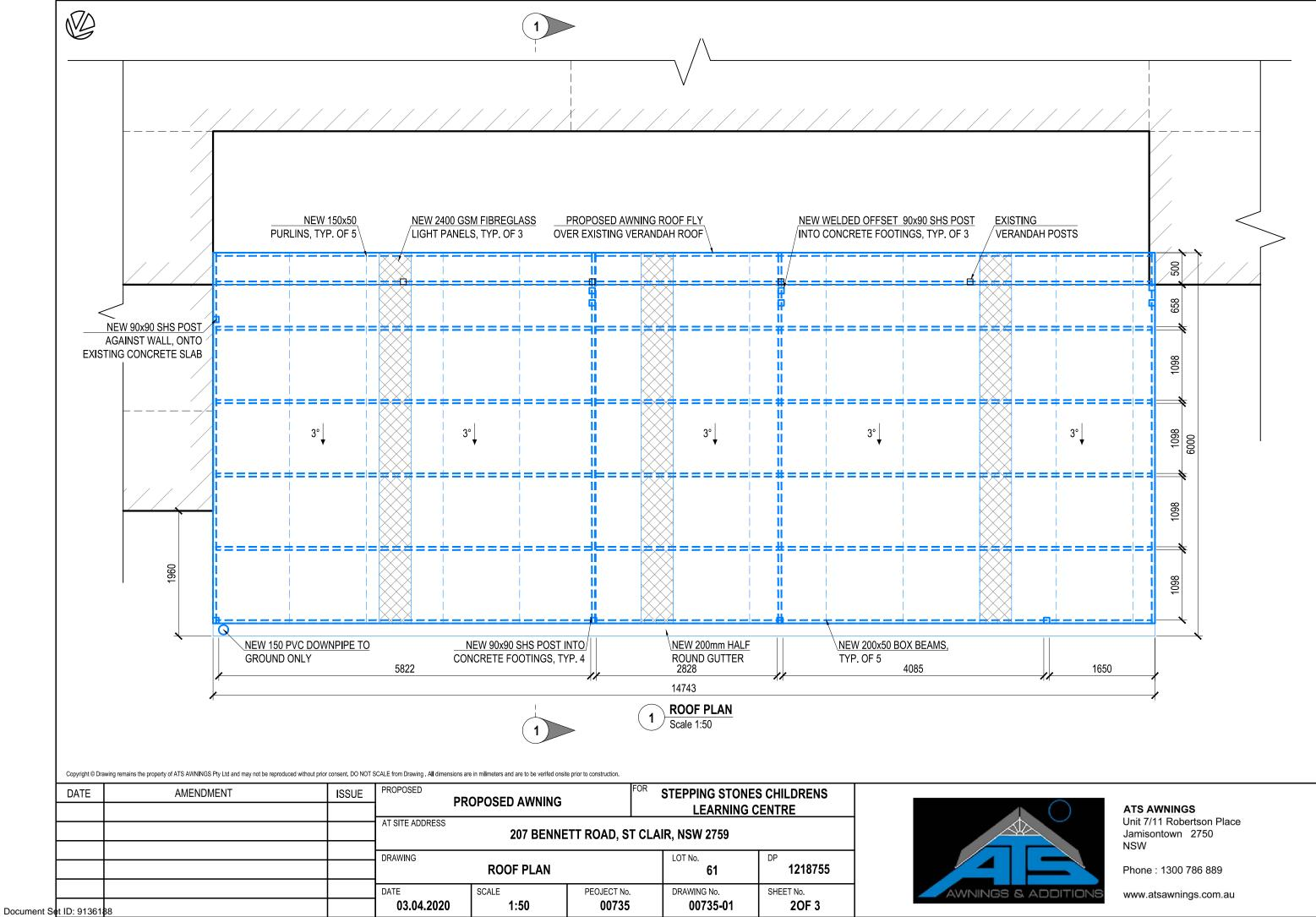
Unit 7/11 Robertson Place Jamisontown 2750 NSW

Phone: 1300 786 889

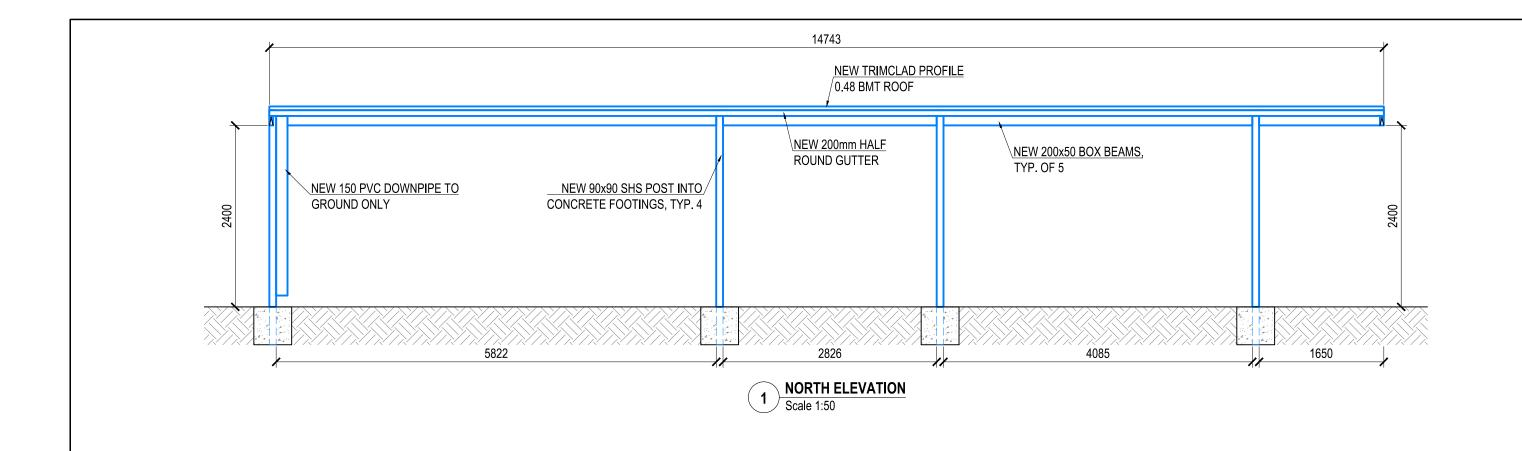
www.atsawnings.com.au

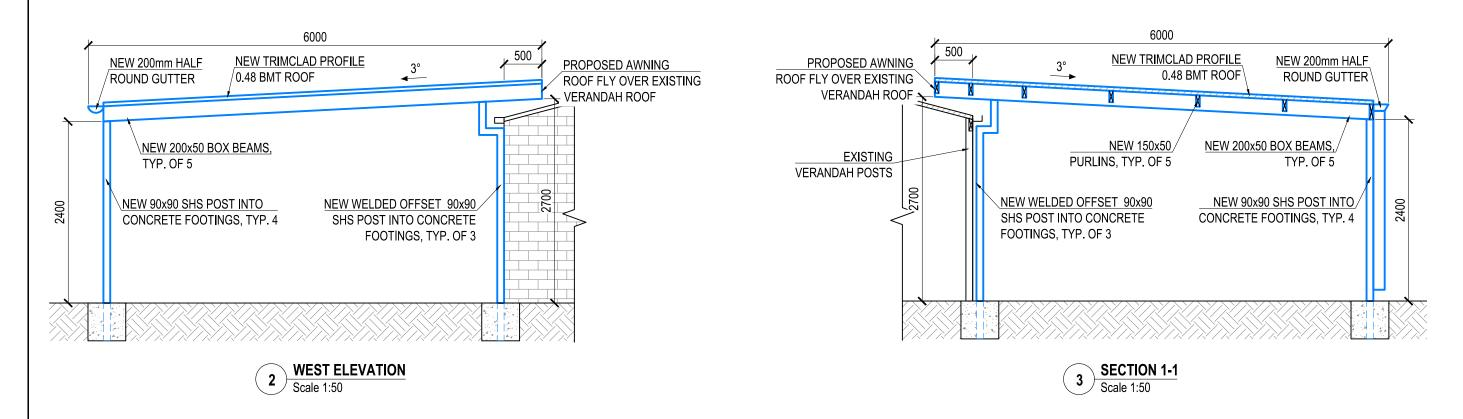
Document Set ID: 9136188

Version: 1, Version Date: 13/05/2020



Version: 1, Version Date: 13/05/2020





Copyright © Drawing remains the property of ATS AWNINGS Pty Ltd and may not be reproduced without prior consent. DO NOT SCALE from Drawing . All dimensions are in millimeters and are to be verified onsite prior to construction.

	DATE	AMENDMENT	ISSUE	PROPOSED PI	ROPOSED AWNING	Į.	OR STEPPING STONES CHILDRENS LEARNING CENTRE		
				AT SITE ADDRESS	207 BENNE	TT ROAD, ST	CLAIR,	NSW 2759	
				DRAWING	ELEVATIONS / SECTION			OT No. 61	DP 1218755
Document Se				DATE 03.04.2020	SCALE 1:50	PEOJECT No. 00735	С	RAWING No. 00735-01	SHEET No. 3 OF 3
Version: 1, V	ersion Date:	13/05/2020							



ATS AWNINGS

Unit 7/11 Robertson Place Jamisontown 2750 NSW

Phone: 1300 786 889

www.atsawnings.com.au