

PLANT SCHEDULE				
BOTANIC NAME	KEY	QTY	POT SIZE	HT (M)
TREES				
ACER 'OCTOBER GLORY' (MAPLE)	AO	1	75L	>10
BRACHYCHITON ACERIFOLIUS (ILLAWARRA FLAME)*	BA	1	45L	5-10
CALLISTEMON 'DAWSON RIVER WEEPER' (BOTTLEBRUSH		3	45L	5-10
MAGNOLIA SOULINGIANA (MAGNOLIA)	MS	2	75L	>10
WATERHOUSIA 'SWEEPER' (WEEPING LILLY PILLY)*	WS	4	75L	>10
SHRUBS				
CALLISTEMON 'ENDEAVOUR' (BOTTLEBRUSH)*	CE	14	200MM	1.5
CALLISTEMON 'SLIM' (BOTTLEBRUSH)*	CA	5	200MM	3
CAMELLIA 'SETSUGEKKA' (CAMELLIA)	CS	18	200MM	3
DIANELLA 'TASRED' (FLAX LILY)*	DT	6	150MM	0.5
DIETIES GRANDIFLORA	DG	8	200MM	1
DORYANTHES EXCELSA (GYMEA LILY)*	DE	3	200MM	1.5
GREVILLEA 'FIREWORKS' (GREVILLEA)*	GF	4	200MM	_
GREVILLEA 'GAUDI CHAUDI' (PROSTRATE GREVILLEA)*	GG	22		SPREAD
GREVILLEA 'SCARLET SPRITE' (GREVILLEA)*	GS	11	200MM	
LIRIOPE 'EVERGREEN GIANT' (LIRIOPE)	LE	20	150MM	
MYOPORUM PARVIFOLIUM (CREEPING BOOBIALLA)*	MY	2	200MM	
ORTHROSANTHUS MULTIFLORUS (MORNING FLAG)*	OM	16	150MM	
PANDOREA JASMINOIDES (PANDOREA)*	PJ	17		CLIMB
PENNISETUM 'PURPLE LEA' (SWAMP FOXTAIL)*	PP	3	150MM	
PHILODENDRON 'XANADU' (PHILODENDRON)	PX	11	200MM	
SYZYGIUM 'HINTERLAND GOLD' (LILLY PILLY)*	SH	22	200MM	_
TRACHELOSPERMUM JASMINOIDES (STAR JASMINE)	TJ	13	150MM	SPREAD

STREET TREES AND TURF TO BE PROTECTED DURING CONSTRUCTION (NOT SHOWN ON CONTOUR PLANS PROVIDED). ANY DAMAGE TO TURF AND STREET TREE TO BE RECTIFIED AS PART OF THE LANDSCAPE WORKS. THE METHODS OF TREE PROTECTION SHALL COMPLY WITH AUSTRALIAN STANDARD 4970-2009 – PROTECTION OF TREES ON DEVELOPMENT SITES' (IF NO DETAILED ARBORICULTURAL IMPACT REPORT IS REOUIRED)



14 York Street, Glenbrook NSW, 2773 ph & fax: 0247395136 mb: 0409123200

email: paul@monaco.net.au

MULGOA SANCTUARY

PROJECT:

CLIENT: KINGSWOOD GOSPEL TRUST

TITLE: DA LANDSCAPE CONCEPT

DATE: SCALE: SHEET No: 02 DEC 19 1:200 - A3 OF JOB No. DRAWN: CJ / PM 5396

> TREE REPORTS LANDSCAPE PLANS VEGETATION MANAGEMENT PLANS

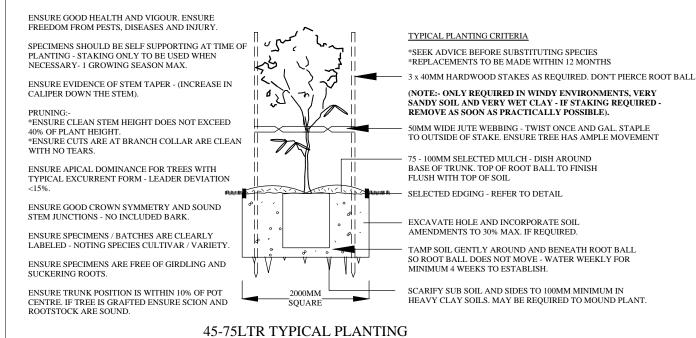


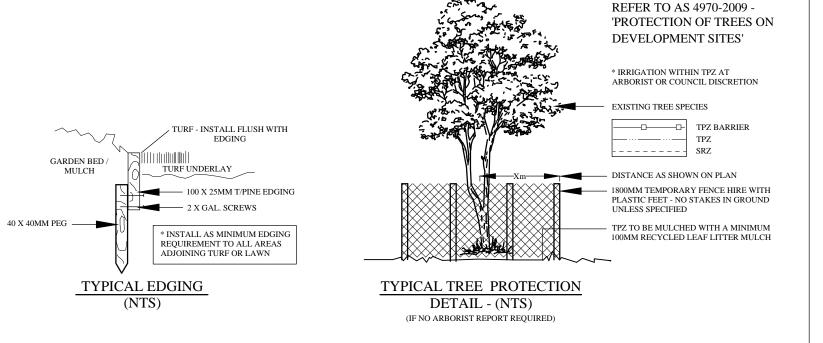


NOTE:- MONACO DESIGNS PL RESERVES THE RIGHT NOT TO UNDERTAKE NOR SUPPLY CERTIFICATION FOR OCCUPATION CERTIFICATE. NOTE:- TO AID COMPLIANCE WITH BASIX LEGISLATION, PLANTS (WHERE APPLICABLE) HAVE BEEN SELECTED FROM THE LOCAL CITY COUNCIL / SHIRE PLANT LISTS. NOTE: - LOCATION OF SEWER MAINS / LINES, WATER PIPES, UNDERGROUND ELECTRICITY AND OTHER SERVICES MUST BE OBTAINED PRIOR TO COMMENCEMENT OF ANY WORK ON SITE. DIAL BEFORE YOU DIG 1100.

CONTRACTORS NOTE:- CALCULATED AREAS DETERMINED BY CAD AND HAVE BEEN ROUNDED UP FOR USE AS A GUIDE ONLY. ALLOW STANDARD PERCENTAGES FOR CUTTING AND WASTAGE. CONFIRM DIMENSIONS AND NUMBERS PRIOR TO QUOTING / ORDERING. COPYRIGHT:- THIS PLAN AND DESIGN IS THE PROPERTY OF MONACO DESIGNS PL. IT IS NOT TO BE COPIED OR REPRODUCED WITHOUT THE WRITTEN PERMISSION OF THE COMPANY. REPRODUCTION PARTLY OR IN FULL CONSTITUTES AN INFRINGEMENT OF COPYRIGHT. FULL TERMS AND CONDITIONS CAN BE OBTAINED FROM MONACO DESIGNS WEBSITE, OR UPON REQUEST. THIS PLAN MAY ONLY BE UTILISED FOR ITS INTENDED PURPOSE ONCE PAYMENT HAS BEEN RECEIVED IN FULL, OR AS PER OUR LETTER OF AGREEMENT. UNAUTHORISED USAGE, REPRODUCTION OR STORAGE SHALL BE TAKEN AS AN ACCEPTANCE OF A USAGE FEE OF \$2200 PER PLAN / SHEET OR PART THEREOF FOR EACH AND EVERY USE.

TYPICAL PLANT SELECTION CRITERIA - AS2303-2015 TREE STOCK FOR LANDSCAPE USE' FOR FULL SPEC.





GENERAL NOTES:-

- * LANDSCAPE CONTRACTOR TO CHECK DA CONDITIONS AND STAMPED LANDSCAPE PLAN BEFORE COMMENCING WORKS TO ENSURE NO ADDITIONS / AMENDMENTS TO PLAN
- * GARDEN BEDS IN OSD BASIN TO CONSIST OF NON FLOATABLE DECORATIVE GRAVEL
- * REFER TO HYDRAULICS ENGINEERS PLAN FOR OSD DETAILS / FINAL LEVELS.
- * MULCHED PLANTING BEDS TO BE A MINIMUM DEPTH OF 75MM AS SELECTED
- * CONTRACTORS RESPONSIBILITY TO CHECK AND ADJUST SOIL pH AS REQUIRED
- * PROVIDE TIMBER EDGE AS A MINIMUM BENEATH FENCING / GATES TO DEFINE TURF AND GARDEN BEDS / PATHWAYS. EDGING TO BE PROVIDED TO ALL AREAS WHERE DIFFERING
- MATERIALS MEET, ie TURF / GARDEN, TURF / GRAVEL PATH ETC.

 * WEED MAT BENEATH GRAVEL PATHWAYS REQUIRED TO LIMIT MUD TRACKING.
- * PREMIUM ORGANIC GARDEN MIX TO BE USED.
- * ALL PLANTS TO BE HEALTHY AND VIGOROUS.
- * CONTRACTOR TO MAKE GOOD TURF ON NATURE STRIP POST CONSTRUCTION.
- * DO NOT SCALE ARCHITECTURAL SETOUT FROM LANDSCAPE DRAWING
- * EXISTING TREE SPREAD APPROXIMATE ONLY. REFER TO TREE REPORT WHEN APPLICABLE.
- * SITE SURVEY PROVIDED BY OTHERS.
- * BUFFALO TURF PREFERRED OVER KIKUYU.

PLANTING AND MAINTENANCE NOTES:-

- * GLAZED OR POLISHED PLANTING HOLES, PARTICULARLY IN CLAY SOILS SHOULD BE AVOIDED. PLANTS
- * GLAZED OR POLISHED FLANTING HOLLS, LARTICOLUME, THE COLUMN TO BE MOUNDED WITHIN THESE SOIL TYPES.

 * PLANTS SHOULD BE PLANTED STRAIGHT, WITH THE TOP OF THE ROOT BALL LEVEL WITH OR SLIGHTLY
- LOWER THAN THE SOIL SURFACE

- LOWER THAN THE SOIL SURFACE.

 * PLANTS SHOULD BE WATERED AS SOON AS POSSIBLE AFTER PLANTING.

 * PLANTING SHOULD BE AVOIDED AT THE HEIGHT OF SUMMER (DECEMBER JANUARY)

 * PLANTS SHOULD BE WATERED AT LEAST WEEKLY FOR SIX WEEKS TO AID ESTABLISHMENT. WATER
 CRYSTALS MAY BE USED TO REDUCE THE AMOUNT OF WATER REQUIRED.

 *IF A FERTILISER IS TO BE APPLIED, A SLOW RELEASE 8 9 MONTH PLANT FOOD PREFERRED.

 * ONLY SPECIES WITHIN THE LANDSCAPE PLAN SHOULD BE PLANTED. PERMISSION SHOULD BE SOUGHT
 BEFORE ALTERING THE PLANT SPECIES LIST (ON MOST OCCASIONS NURSERIES CAN SUBSTITUTE).

 * STOCK SHOULD BE FREE OF PESTS, DISEASE AND WEEDS AND NOT POT BOUND.

 * REPLACEMENT PLANTS SHOULD BE MADE AVAILABLE FOR ANY LOSSES OF PLANT STOCK THAT MAY
 OCCULE FOR A MINIUM 12 MONTH PERIOD

- OCCUR FOR A MINIMUM 12 MONTH PERIOD
- * WEEDS SHOULD BE REMOVED ON A FORTNIGHTLY BASIS.

 * PEST OR DISEASE SAMPLES TO THE LOCAL NURSERY FOR IDENTIFICATION AND APPROPRIATE REMEDY.



SEDIMENT BARRIER

BUFFER ZONE

GRASSED AREA

NOTE:- LOCATION OF SEWER MAINS / LINES, WATER PIPES, UNDERGROUND ELECTRICITY AND OTHER SERVICES MUST BE OBTAINED PRIOR TO COMMENCEMENT OF ANY WORK ON SITE. DIAL BEFORE YOU DIG 1100.

NOTE:- MONACO DESIGNS PL RESERVES THE RIGHT NOT TO UNDERTAKE NOR SUPPLY CERTIFICATION FOR OCCUPATION CERTIFICATE.

NOTE:- TO AID COMPLIANCE WITH BASIX LEGISLATION, PLANTS (WHERE APPLICABLE) HAVE BEEN SELECTED FROM THE LOCAL CITY COUNCIL / SHIRE PLANT LISTS.

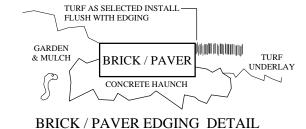
CONTRACTORS NOTE:- CALCULATED AREAS DETERMINED BY CAD AND HAVE BEEN ROUNDED UP FOR USE AS A GUIDE ONLY. ALLOW STANDARD PERCENTAGES FOR CUTTING AND WASTAGE. CONFIRM DIMENSIONS AND NUMBERS PRIOR TO QUOTING / ORDERING. COPYRIGHT:- THIS PLAN AND DESIGN IS THE PROPERTY OF MONACO DESIGNS PL. IT IS NOT TO BE COPIED OR REPRODUCED WITHOUT THE WRITTEN PERMISSION OF THE COMPANY, REPRODUCTION PARTLY OR IN FULL CONSTITUTES AN INFRINGEMENT OF COPYRIGHT. FULL TERMS AND CONDITIONS CAN BE OBTAINED FROM MONACO DESIGNS WEBSITE, OR UPON REQUEST. THIS PLAN MAY ONLY BE UTILISED FOR ITS INTENDED PURPOSE ONCE PAYMENT HAS BEEN RECEIVED IN FULL, OR AS PER OUR LETTER OF AGREEMENT. UNAUTHORISED USAGE, REPRODUCTION OR STORAGE SHALL BE TAKEN AS AN ACCEPTANCE OF A USAGE FEE OF \$2200 PER PLAN / SHEET OR PART THEREOF FOR EACH AND EVERY USE

DISTURBED AREA

DIRECTION OF FLOW

GEOTEXTILE EMBEDDED

200mm INTO GROUND



FINISH TURE FLUSH WITH EDGE BUFFALO PREFERRED SPECIES 100MM DEPTH OF TOP SOIL PAVING OR EDGING AS DETAILED BRICK / PAVER CULTIVATE SUB

TURF PREPERATION DETAIL

ph & fax: 0247395136 mb: 0409123200 email: paul@monaco.net.au PROJECT: PROPOSED MEETING HALL ADDRESS: PROPOSED ROAD, MULGOA SANCTUARY CLIENT: KINGSWOOD GOSPEL TRUST LANDSCAPE DETAILS SCALE: DATE: SHEET No: 02 DEC 19 1:200 - A3 OF JOB No. DRAWN: 5396 P MONACO TREE REPORTS LANDSCAPE PLANS VEGETATION MANAGEMENT PLANS

14 York Street, Glenbrook NSW, 2773