

STATEMENT OF ENVIRONMENTAL EFFECTS & STATEMENT OF HERITAGE IMPACT

Advertising Panel at Emu Plains Kids Place 4 Lawson Street, EMU PLAINS

Revision	Date	Approved by
DA	18/4/2017	RMC



penrithcity.nsw.gov.au

STATEMENT OF ENVIRONMENTAL EFFECTS PROPOSED SIGNAGE

Lot 7042 DP793967

INTRODUCTION

This Statement of Environmental Effects has been prepared by Rosemarie Canales, BArch., M.Herit.Cons., Architectural Supervisor from Penrith City Council.

The statement has been prepared to accompany a Development Application for: Proposed Signage illustrated below:



SITE

Property Description: Lot 7042 DP 93967 Street Address: 4 Lawson Street, Emu Plains.

The land is identified as Lot 7042, DP793967 contained within an irregular shaped land parcel with a site area of 6171msq .

The land is contained to the north and east by Dukes Oval Lot 7051 DP1055094, to the south by Great Western Highway, to the south and southwest by Part Lot 1 DP 650753 containing a locally listed heritage identified the former Emu Plains Public School, and to the north west Lawson Street, Emu Plains.

The site is part of Childhood Education and Care precinct, which contains

- 1) Carpark entry from Lawson Street, Emu Plains
- 2) Emu Village OOSH (former Emu Plains Library)
- 3) Emu Plains Kids Place Early Childhood Education and Care
- 4) Emu Plains Community Centre
- 5) Former Emu Plains Public School



Figure 1: Aerial Subject site-highlighted Source: PCC Exponare, Date: 2017 20 March







Emu Village OOSH (Former Emu Plains Library)



Emu Plains Neighbourhood Centre



Former Emu Plains Public School



Former Emu Plains Public School toilet



Former Emu Plains Public School Kitchen

EXISTING SIGNAGE

The site has an existing sign located along Great Western Highway. The existing sign identifies Emu Plains Kids Place, providing contact details, designed to follow Council's corporate branding, colours and fonts.



Source: Nearmap 24/3/2017

Source: Nearmap 24/3/2017

PROPOSED SIGNAGE

The proposed sign will be located on the grass area within the Carpark accessed from Lawson Street, providing wayfinding for the site.

The sign will be similar to the existing sign located along Great Western Highway. Following Council's corporate branding, colours and fonts.

The sign will be secured in metal frame standing1240m wide x 3500mm in height.

Location of sign





PLANNING POLICIES AND CONTROLS

The proposed development has been assessed in accordance with the matters for consideration under Section 79C of the Environmental Planning and Assessment Act 1979, and having regard to those matters, the following documents have been reviewed, with a number of matters addressed:

Penrith Local Environment Plan 2010

The Penrith Local Environmental Plan 2010 is now in force and applies to most of the City. It replaces most of the existing Local Environmental Plans and Interim Development Orders that applied to Penrith, along with the Penrith Planning Scheme.

The proposed work has been reviewed against the Penrith Local Environment Plan 2010 for compliance.

ITEM	Local Environment Plan 2010	COMMENT	COMPLIANCE Y/N
Part 1	Preliminary	Na	Na
Part 2	Permitted or Prohibited developments	Na	Na
2.1	Land use zone	Land is identified as RE1 Public Recreation	Y No change to existing
Land Use Table	 RE1 Public Recreation Objectives of zone To enable land to be used for public open space or recreational purposes. To provide a range of recreational settings and activities and compatible land uses. To protect and enhance the natural environment for recreational purposes. To ensure that development is secondary and complementary to the use of land as public open space, and enhances public use, and access to, the open space. To provide land for the development of services and facilities by public authorities for the benefit of the community. 2. Permitted without consent 	No change to change of use.	Y No change to existing use.
	Boat launching ramps; Boat sheds; Building identification signs; Business identification signs; Car parks; Charter and tourism boating facilities; Child care centres; Community facilities; Environmental		

	facilities; Environmental protection works; Flood mitigation works; Function centres; Information and education facilities; Jetties; Kiosks; Markets; Moorings; Public administration buildings; Recreation areas; Recreation facilities (indoor); Recreation facilities (outdoor); Respite day care centres; Restaurants or cafes; Roads; Water recreation structures; Water storage facilities		
	4 Prohibited Any other development not specified in item 2 or 3		
Part 3	Exemption and Complying development	Na	Na
Part 4	Principle development standards	Na	Na
Part 5	Miscellaneous	Na	Na
5.10	Heritage Conservation 5.c. Heritage Assessment on land on which a heritage item is in the vicinity	Locally listed heritage item - Former Emu Plains Public School (Schedule 5 item 76 on the Penrith 2010 LEP) is located on the neighbouring site (Part Lot 1/DP 650753) "Significant as a development of this area as a village in the mid-late 19th Century (Fox * Associates 1987: EP-22).	Y The sign is minor and located as some distance from the heritage items. The scale of the sign is insignificant in comparisons to the heritage item, and will cause no visual or physical impact the significance to the heritage item.
Part 6	Urban release areas	Na	Na
Part 7	Additional Local Provisions	Na	Na
Part 8	Local Provisions - Penrith City Centre	Na	Na
Part 9	Penrith Panthers site	Na	Na

PENRITH LOCAL ENVIRONMENT PLAN 1991 (Environmental Heritage Conservation)

The Penrith Local Environment Plan 1991 (Environmental Heritage Conservation) 1991 was adopted by Council on 24 February 2012. The proposed work has been reviewed against The Penrith Local Environment Plan 1991 for compliance.

	COMPLIANCE TABLE PENRITH LOCAL ENVIRONMENTAL PLAN (Environmental Heritage Conservation 1991)					
ITEM	DESCRIPTION	COMMENT	COMPLIANCE Y/N			
Part 1	Preliminary	Na	Na			
Part 2	Special provisions	Na	Na			
2.8	Heritage Item	Locally listed heritage item - Former Emu Plains Public School (Schedule 5 item 76 on				

2.9	Development in the vicinity of a	the Penrith 2010 LEP) is located on the neighbouring site (Part Lot 1/DP 650753) "Significant as a development of this area as a village in the mid-late 19th Century (Fox * Associates 1987: EP-22).	from the heritage items. The scale of the sign is insignificant in comparisons to the heritage item, and will cause no visual or physical impact the significance to the heritage item. Y
	heritage item	heritage items in the vicinity including: items within Dukes Oval (WWI memorial) and Melrose Hall in the neighbouring allotment.	Heritage assessment combined within this report. The sign will be located within the site and have no visual physical connection to the heritage items in the vicinity
2.10	Heritage Conservation areas	Na	Na
2.11	Heritage advertisements	Na	Na
2.12	Conservation incentives relating to heritage items	Na	Na

PENRITH DEVELOPMENT CONTROL PLAN 2014

The Penrith Development Control Plan 2014 was adopted by Council on 23 March 2015 The proposed work has been reviewed against the Penrith Development Control Plan 2014 for compliance.

	ANCE TABLE H DEVELOPMENT CONTROL PLAN	2014	
ITEM	DESCRIPTION	COMMENT	COMPLIANCE Y/N
Part A	Introduction	Na	Na
Part B	Development Control Principles	Na	Na
Part C	City Wide Controls		
C1	Site planning and Design Principles	The proposed work will be contained within the site	Y
C2	Vegetation management	Na No change to existing	Na
C3	Water Management	Na No Change to existing	Na
C4	Land Management	Na No change to existing	Na
C5	Waste Management	Na No change to existing	Na
C6	Landscape design	Na No Change to existing	Na
C7	Culture and heritage	Heritage item in the immediate vicinity.	Y No impact

		No visual or physical impact	Assessment addressed in SEE
C8	Public Domain	Na No Change to existing	Na
C9	Signage and Advertising	New way finding sign Consistent with Objects of DCP C9	Y
C10	Transport Access and Parking	Na No change to existing	Na
C11	Subdivision	Na No change to existing	Na
C12	Noise and Vibration	Na No change to existing	Na
C13	Infrastructure services	Na No change to existing	Na
D	Land use		
D1	Rural	Na No change to existing	Na
D2	Residential	Na No change to existing	Na
D3	Commercial and retail development	Na No change to existing	Na
D4	Industrial	Na No change to existing	Na
D5	Other Land uses - childcare		
Part A	Background	Na No change to existing	Na
Part B	Objective	Na No change to existing	Na
Part C	Controls		
C.1	Work based Child Care Centre	Na No change to existing	Na
C.2	Location	Na No change to existing	Na
C.3	Design, scale and site frontage	Na No change to existing	Na
C.4	Built form	Na No change to existing	Na
C.5	Vehicle Access, circulation and parking	Na No change to existing	Na
C.6	Noise	Na No change to existing	Na
C.7	Shade	Na No change to existing	Na
C.8	Landscaping	Na No change to existing	Na
C.9	Private dwelling	Na No change to existing	Na
C.10	Out of School Care	Na No change to existing	Na
C.11	Lifting the Bar	Na No change to existing	Na
E	Key Precincts	Na No change to existing	Na
F	Other relevant info	Na No change to existing	Na
F4.1	Plans and drawings	Na No change to existing	Na

F4.2	Statement of Environmental Effects	Na No change to existing	Na
F4.3	Building sustainability	Na	Na
		No change to existing	
F4.4	Landscape	Na	Na
		No change to existing	
F4.5	Erosion Sediment Control	Na	Na
		No change to existing	
F4.6	Stormwater Drainage	Na	Na
1 1.0	Stormator Branago	No change to existing	
F4.7	Waste management	Na	Na
1 4.7	Waste management	No change to existing	
F4.8	Transport and Traffic Impact	No change to existing	Na
14.0	Assessment	No change to existing	ING
F4.9	Works to Trees	No change to existing	Na
14.9	WORKS to Trees	No change to existing	INd
F4.10	Bush Fire Assessment	No change to existing	Na
F4.10	Bush Fire Assessment		INA
F 4 4 4		No change to existing	N-
F4.11	Flood Study	Na	Na
F 4.40		No change to existing	N
F4.12	Visual Impact	Na	Na
		No change to existing	
F4.13	Heritage	Na	Na
		No change to existing	
F4.15	Contamination	Na	Na
		No change to existing	
F4.16	Noise Impact Statement	Na	Na
		No change to existing	
F4.17	Requirements relating to land	Na	Na
	stability, excavation and filling	No change to existing	
F4.18	Water management	Na	Na
		No change to existing	
F4.19	Dust Suppression	Na	Na
		No change to existing	
F4.20	Odour Suppression	Na	Na
		No change to existing	
F4.21	Social Impact	Na	Na
		No change to existing	
F4.22	Economic Impact	Na	Na
		No change to existing	
F4.23	Environmental Impact	Na	Na
0		No change to existing	
F4.24	Urban Design	Na	Na
1.1.27	Ciban Dooign	No change to existing	
F4.25	Infrastructure delivery	No change to existing	Na
17.20		No change to existing	i va
	3d Modelling	Na	Na
F4.26			

NATIONAL CONSTRUCTION CODE

The proposed sign is not a structure therefore its association with the National Construction Code (NCC) is not relevant.

EDUCATIONS AND CARE SERVICES NATIONAL REGULATIONS

The proposed sign is not a structure therefore its association with the Education and Care Services National Regulations 2012 is not relevant.

HERITAGE ASSESSMENT

All the heritage item associated with the site containing Emu Plains Kids Place, Former Emu Plains Public School and the adjacent properties Dukes Oval – WWI memorial and neighbouring property Melrose Hall are locally listed heritage items. All these heritage items have inventories appended to this report. As a result only the Statement of Significance has been noted below to address impacts and mitigations.

STATEMENT OF SIGNIFICANCE

Former Emu Plains Public School

"The school complex provides the focus for appreciating the development of a village centre at Emu Plains over the nineteenth century with the construction of public buildings to serve the community. The original building is an excellent example of a medium sized rural school building design developed by George Allen Mansfield, the architect of the Council of Education, and there is pater c1910s weatherboard addition. The complex demonstrates the emergence of the provision of public education within the LGA following the Public Schools Act of 1866. While there are other school buildings or comparable date in the LGA, this school building is the only example constructed in sandstone and has a setting embellished by the nearby park reserve and mature stone pines in the school grounds that appear to date form the 1880s. "

Melrose Hall:

"This modest public building is significant in Emu Plains for its historic association with the provision of a hall for community uses with the park reserve, a role that continues to this day"

WWI Memorial

"Located within the Penrith/Emu Plains localities, the memorial demonstrates the contribution of the local community in the conflict of the 1914-1918 war. The memorial in its scale, material and stylistic traits reflects the age of its dedication, while the sitting in the park demonstrates the role of the park as the focus for the community activities. The memorial serves to inform the present community about past events of local national significance."

ASSESSMENT OF IMPACT AND MEASURES TO MITIGATE IMPACT

The following addresses the impacts and mitigating effects of the proposed Advertising Panel on the heritage items location within the site and in the immediate vicinity.

Former Emu Plains Public School

The advertising sign will be located some distance from the Former Public School providing a visual buffer between the proposed sign and the Former Public School

The new advertising sign will have no physical, or negligible visual impact on the Former Emu Plains Public School, nor the assessed significance.

WWI Memorial:

The proposed advertising sign will be located some distance from the Memorial. There are a number of elements including the playground and large trees that provide a visual buffer between the proposed sign and the Memorial.

The proposed advertising sign will have no physical, or visual impact on the WWI Memorial, nor the assessed significance.

Melrose Hall:

The proposed advertising sign will be located some distance from Melrose Hall. There are a number of elements including the playground and large trees that provide a visual buffer between the proposed sign and Melrose Hall.

The proposed advertising sign will have no physical, or visual impact on Melrose Hall nor the assessed significance.

CONCLUSION

The proposed development has been considered in light of Penrith City Council's planning controls.

The proposed advertising sign will have no effect on the environmental or heritage Impact of the built environment or surrounds.

The sign will provide a positive impact to the site provide wayfinding for visitors to the site identifying both the Emu Plains Kid Place and the Emu Village Out of School Hours Care.

Rosemarie Canales Penrith City Architectural Supervisor Architect Registered NSW #7769

Appendix

Former Emu Plains Public School

Penrith Heritage Inventory State Heritage Inventory					
Item Name:	Emu Plains	Public So	hool (Forme	r) & Tree	S
Location:	207-219 Great Western Highway, Emu Plains [Penrith]				
Address:	207-219 Great Wes	tern Highway	DUAP Region:	Sydney West	
Suburb / Nearest Town:	Emu Plains 2750		Historic region:	Sydney	
Local Govt Area:	Penrith		Parish:		
State:	NSW		County:	Cumberland	
Address:	Lawson Street		DUAP Region:	Sydney West	
Suburb / Nearest Town:	Emu Plains 2750		Historic region:	Sydney	
Local Govt Area:	Penrith		Parish:		
State:	NSW		County:		
Other/Former Names:	Emu Plains Public S	chool			
Area/Group/Complex:				Group I	D:
Aboriginal Area:					
Curtilage/Boundary:					
Item Type:	Built	Group: Edu	cation Cat	tegory: School	- State (public)
Owner:	Local Government				
Admin Codes:	39612	Code 2:		Code 3: Curre	ent LEP Item
Current Use:	Community Arts Cer	ntre			
Former Uses:	Public School				
Assessed Significance:	Local		Endorsed Signif	icance:	
Statement of Significance:	at Emu Plains over the community. The building design deve Education, and them the emergence of the Schools Act of 1866 this school building it	he nineteenth cent e original building is aloped by George / e is a later c.1910s e provision of publ . While there are d is the only example nearby park reserv	s for appreciating the da ury with the constructions an excellent example When Mansfield, the arc weatherboard addition ic education within the other school buildings of constructed in sandst e and mature stone pin	on of public build of a medium siz hitect of the Cou . The complex of LGA following th of comparable dat one and has a se	ings to serve ed rural school ncil of demonstrates e Public te in the LGA, etting
Historical Notes or Provenance:	A stone school build	ling was erected in	1877 to a design by G	eorge Mansfield.	
Themes:	National Theme	State Theme	Local	Theme	
	3. Economy	Industry	(none	Second Second	
	6. Educating	Education	Rural	villages	
	St	ate Heritage Inv	entory		
ate: 27/03/2017		ull Report with In			Page 1

Pe	enrith Heritage Inventory State Heritage Inventory	SHI Number 2260076 Study Numbe EP-23
	Emu Plains Public School (Former)	
Location:	207-219 Great Western Highway, Emu Pla	ains [Penrith]

Designer:	George Allen Mansfield			
Maker / Builder:				
Year Started:	Year Completed:	1877	Circa:	No
Physical Description:	Located on ground higher than the s comprising grounds originally acquir The building includes classroom blo tlock is representative of school buil sheeted in Colorbond corrugated me hewn blocks contrasting with fine chi attached former teacher's residence building has an asymmetrical front ef flanking gabled and half-hipped roofs complex of buildings is prominently s bookend with Melrose Hall to the ea: entry into the town and is part of a co park complex. The grounds of the s an avenue of mature stone pines wh the school. The weatherboard class a gabled roof.	ed for school ck attached t dings of the e tal. The build selled quoins is similarly cc evation with s with contrass ited on the G st. Set within allection of cc chool reserve ich appear to	use excised o the teacher prain its steep ding is constr a s and window onstructed in a prominent of sting entry po freat Westerr Emu Park th mmunity rela e are in part li b contempo	from the Emu Park reserve. 's residence. The classroom p pitched gabled roof now ucted in sandstone with rough and door margins. The stone masomy. The school gabled projecting bay and roh and verandah. The h Highway and forms a e school provides a sense of ited structures and uses in the ed (on Lawson Street) with orary with the early years of
Physical Condition:	Excellent condition.			
Modification Dates:				
Recommended Management:				
Management:				
Further Comments:	Listing includes trees and brick toilet	5		
Criteria a)	The school complex demonstrates the LGA over the latter decades of the 1866.			
	The school complex demonstrates the Plains over the nineteenth century and cater for the needs of this community	nd the develo		
Criteria b)				
Criteria c)	The classroom block and teacher's n	esidence are	excellent exa	amples of a rural school
	State Heritage Ir	ventory		
te: 27/03/2017	Full Report with			Page 2

		leritage eritage Inve		tory		2	H Number 260076 tudy Numbe
							EP-2
Item Name:	Emu Pl	ains Pub	olic Scho	ool (For	mer) & Tr	rees	
Location:	207-219 Great Western Highway, Emu Plains [Penrith]						
	Education. W	/hile the buildin	gs reflect the C	Council's mode	architect of the design for rura ts construction.		
	present an er public building	semble of high	note in generation of the second such as the rails	al area, and co	elaborated stylis mplement other he stone pines p	contempo	orary
		of the school ne se of entry into		erve and adja	cent to the Grea	at Western	ı Highway
Criteria d)	The building	continues to fur	munity related	d use.			
Criteria e)							
Criteria f)	The complex construction.	of school build	ings is rare in t	he LGA in con	sideration of its	sandstone	e
Criteria g)	century and e a village settle	early part of the ement at this in	twentieth center portant locatio	ury which colle n at the foothil	s erected over the ctively demonst Is of the Blue M coric and aesthe	rate the p ountains.	attern of
Integrity / Intactness:	High external	У					
References:	Author		Title				Year
Studies:	Author		Title			Number	Year
	Paul Davies Pty	r. Ltd.	Penrith Her	ritage Study Revie	9W	EP-23	2005
						EP-23	
					DI N		
Parcels:	Parcel Code	LotNumber	Section	Plan Code	Plan Number		
Parcels:	Parcel Code PART LOT 1	LotNumber 1	Section	Plan Code DP	650753		
Parcels: Latitude:			Section	DP			
			Section	DP	650753		
Latitude:			Section	DP Spatial	650753 Longitude:		
Latitude: Location validity:			Section Easting:	DP Spatial	650753 Longitude: Accuracy:	g;	
Latitude: Location validity: Map Name:				DP Spatial	650753 Longitude: Accuracy: Map Scale:		Date:
Latitude: Location validity: Map Name: AMG Zone:	PART LOT 1 Name: Pennith Local En	1 vvironmental Plan 1	Easting:	DP Spatial	650753 Longitude: Accuracy: Map Scale: Northin: Numbr		
Latitude: Location validity: Map Name: AMG Zone:	PART LOT 1 Name: Penrith Local En Local Environme	1 vvironmental Plan 1	Easting:	DP Spatial	650753 Longitude: Accuracy: Map Scale: Northiny Rumbe EP-23	er:	20/12/1991
Latitude: Location validity: Map Name: AMG Zone:	PART LOT 1 Name: Penrith Local En Local Environme Heritage study	1 vvironmental Plan 1	Easting:	DP Spatial	650753 Longitude: Accuracy: Map Scale: Northiny EP-23 226007	er:	20/12/1991 1/11/2007
Latitude: Location validity: Map Name: AMG Zone:	PART LOT 1 Name: Penrith Local En Local Environme	1 vvironmental Plan 1	Easting:	DP Spatial	650753 Longitude: Accuracy: Map Scale: Northiny Rumbe EP-23	er:	20/12/1991
Latitude: Location validity: Map Name: AMG Zone:	PART LOT 1 Name: Penrith Local En Local Environme Heritage study	1 vvironmental Plan 1 ental Plan	Easting:	DP Spatial Title:	650753 Longitude: Accuracy: Map Scale: Northiny EP-23 226007	er:	20/12/199

This report was produced using the Hentage Database Software provided by the Hentage Branch, NSW Department of Planning.

Penrith Heritage Inventory State Heritage Inventory					
Item Name:	& Tree	s			
Location:	207-219 Great Wester	rn Highway, Emu Pla	ins [Per	nrith]	
	Heritage study		EP-23(a)	1/04/1987	
	National Trust of Australia Register				
	Register of the National Estate	Community Arts Centre	14612	18/04/1989	
Built Form:					
Allotment and Setback:					
Height:					
Fences:					
Driveways and Garages:					
Building Materials:					
Data Entry:	Date First Entered: 15/12/1999	Date Updated: 28/11/2007	State	us: Partial	

Date: 27/03/2017

State Heritage Inventory Full Report with Images

Page 4

This report was produced using the Hentage Database Software provided by the Hentage Branch, NSW Department of Planning.

P	Penrith Heritage Inventory	
	State Heritage Inventory	Study Number EP-23
item Name:	Emu Plains Public School (Former)	& Trees
Location:	207-219 Great Western Highway, Emu Pla	ins [Penrith]

lmage*l*s:



Caption:	Community Arts Centre
Copyright:	Paul Davies Pty Ltd
Image by:	Paul Davies Pty Ltd
Image Date:	7/11/2004
Image Number:	
Image Path:	
Image File :	2260076a.jpg
Thumb Nail Path:	
Thumb Nail File:	

State Heritage Inventory				
Date: 27/03/2017	Full Report with Images	Page 5		

This reportives produced using the Heritage Database Software provided by the Heritage Branch, NSU Department of Ranning.

Pe	enrith Heritage Inventory	SHI Number 2260076
	State Heritage Inventory	Study Number EP-23
ltem Name:	Emu Plains Public School (Former)	& Trees
Location:	207-219 Great Western Highway, Emu Pla	ins [Penrith]

Im age/s :



Caption: Community Arts Centre Copyright: Paul Davies Pty Ltd Image by: Paul Davies Pty Ltd Image Date: 7/11/2004 Image Number: Image Path: Image File: 2260076c.jpg Thumb Nail Path: Thumb Nail File:

	State Heritage Inventory	
Date: 27/03/2017	Full Report with Images	Page 6

This report was produced using the Heritage Database Software provided by the Heritage Branch, NSCI Department of Ranning.

P	enrith Heritage Inventory	SHI Number 2260076
	State Heritage Inventory	Study Number EP-23
ltem Name:	Emu Plains Public School (Former)	& Trees
Location:	207-219 Great Western Highway, Emu Pla	ins [Penrith]

Imagels:



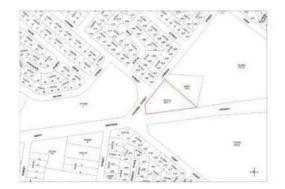
Caption:	Community Arts Centre
Copyright:	Paul Davies Pty Ltd
Image by:	Paul Davies Pty Ltd
Image Date:	8/05/2006
Image Number:	
Image Path:	
Image File :	2260076b2.jpg
Thumb Nail Path:	
Thumb Nail File:	2260076t2.jpg

	State Heritage Inventory	
Date: 27/03/2017	Full Report with Images	Page 7

This reportives produced using the Heritage Database Software provided by the Heritage Branch, NSU Department of Ranning.



image/s :



Caption: Community Arts Centre Copyright: Paul Davies Pty Ltd Image Date: 19/07/2006 Image Number: M1/1 Image Path: Image File: 2260076b1.jpg Thumb Nail Path: Thumb Nail File: 2260076t1.jpg

 State Heritage Inventory

 Date: 27/03/2017
 Full Report with Images
 Page 8

This reportions produced using the Heritage Database Software provided by the Heritage Branch, NSC) Departmento F Panning.

WWI Memorial

-	enrith Herit State Heritag	-	<i>cory</i>	Study Numb EP-2
Item Name:	War Memor	ial- Emu Pa	rk	
Location:	Great Wester	n Highway,Pa	rk & Lawsor	n Streets, Emu Plain
Address:	Great Western Highw Streets	vay,Park & Lawson	DUAP Region:	Sydney West
Suburb / Nearest Town:	Emu Plains 2750		Historic region:	Sydney
Local Govt Area:	Penrith		Parish:	
State:	NSW		County:	Cumberland
Other/Former Names:				
Area/Group/Complex:				Group ID:
Aboriginal Area:				
Curtilage/Boundary:	Emu Park			
Item Type:	Built	Group: Monume	ents and Mem Ca	tegory: War Memorial
Owner:	Local Government			
Admin Codes:	65404	Code 2:		Code 3: Current LEP Item
Current Use:				
Former Uses:				
Assessed Significance:	Local		Endorsed Signif	ficance:
Statement of Significance:	of the local communit materials and stylistic demonstrates the role	ty in the conflict of the c traits reflects the age e of the park as the fo	1914-1918 war. The of its dedication, we cus for community	I demonstrates the contribution he memorial in its scale, while the siting in the park activities. The memorial local and national significance.
Historical Notes or Provenance:				
Themes:	National Theme	State Theme	Local	Theme
	9. Phases of Life	Events	Reco	ognition of past events
Designer: Maker / Builder:				
Year Started:	Year	Completed: 192	0 Circa:	No
Physical Description:				
	- TAW	te Heritage Invent		
ate: 11/04/2017		ull Report with Image		Page 1

Pe		leritage		tory		22	60075
	State H	leritage Inve	ntory			U.	EP-22
Item Name:	War Me	emorial-l	Emu Pa	rk			
Location:	Great W	estern Hig	hway,Pa	rk & Laws	son Street	s, Emu	Plain
	stela mounte families who within Emu F the town plan this was cons	d on a plinth of served in World ark the memoria and the placer sidered the mos	two steps. The War One with al serves to pro- nent of the me t suitable place	e memorial con the engraved ovide a focus f morial in the p e. In recent ye	ed in a Neo-Egy mmemorates the names highligh or a public spac ark evidently ref ars the memoria ling fence and s	e men from ted in gilt. e in the cer lects the se al has been	local Set htre of ense that
Physical Condition:	Good conditi	on.					
Modification Dates:	Recent lands	caping and fend	aing				
Recommended Management:							
Management:							
Further Comments:							
Criteria a)	The memoria of 1914-1918		the contributio	on of the local o	community in the	e conflict of	the war
Criteria b)	The war men	norial demonstra	ates familial as	sociations with	the local area.		
Criteria c)	The memoria	l in its scale, ma	aterials and sty	listic traits refl	ect the age of its	dedication	1.
Criteria d)	The memoria national signi		m the present	community ab	out past events	of local and	d
Criteria e)							
Criteria f)							
Criteria g)	The memoria	l is representati	ve of its era.				
Integrity / Intactness:	High						
References:							
Studies:	Author		Title			Number EP-22	Year
	Paul Davies Pt	y. Ltd.	Penrith He	ritage Study Revi	9W	EP22	2005
Parcels:	Parcel Code	LotNumber	Section	Plan Code	Plan Number		
	LOT	7051		DP	1055094		
Latitude:					Longitude:		
Location validity:				Spatial	Accuracy:		
Map Name:					Map Scale:		
ANO 7			Fastina.		N a sella ? sa		
ate: 11/04/2017			itage Invento ort with Image				Page 2

Penrith Heritage Inventory State Heritage Inventory				
	War Memorial- E Great Western High	mu Park way,Park & Lawson \$	Streets, E	mu Plain
AMG ZONE:		Easung:	Norming:	
Listings:	Name: Penrith Local Environmental Plan 199	Title:	Number:	Date:
	Local Environmental Plan	War Memorial, Emu Pa	rk EP-22	20/12/1991
	Heritage study		2260075	1/11/2007
	Heritage study	War Memorial, Emu Pla	in EP-22	1/04/1987
Built Form:				
Allotment and Setback:				
Height:				
Fences:				
Driveways and Garages:				
Building Materials:				
Data Entry:	Date First Entered: 15/12/1999	Date Updated: 28/11/2007	Stat	us: Partial

Date: 11/04/2017

State Heritage Inventory Full Report with Images

Page 3

This report was produced using the Hentage Database Software provided by the Hentage Branch, NSW Department of Planning.

Pe	enrith Heritage Inventory State Heritage Inventory	SHI Number 2260075 Study Number EP-22
ltem Name:	War Memorial- Emu Park	
Location:	Great Western Highway,Park & Lawson S	treets, Emu Plain


lmage/s:



Caption: War Memorial Copyright: Paul Davies Pty Ltd Image by: Paul Davies Pty Ltd Image Date: 7/11/2004 Image Number: Image Path: Image File: 2260075a.jpg Thumb Nail Path: Thumb Nail File:

	State Heritage Inventory	
Date: 11/04/2017	Full Report with Images	Page 4

This reportives produced using the Heritage Database Software provided by the Heritage Branch, NSU Department of Hanning.



	State Heritage Inventory	
Date: 11/04/2017	Full Report with Images	Page 5

This report was produced using the Heritage Database Software provided by the Heritage Branch, NSW Department of Planning.

P	enrith Heritage Inventory State Heritage Inventory	SHI Number 2260075 Study Number EP-22
ltem Name:	War Memorial- Emu Park	
Location:	Great Western Highway,Park & Lawson S	treets, Emu Plain

Imagels:



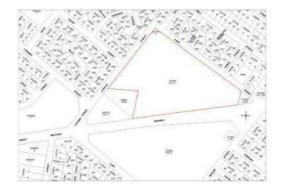
Caption:	War Memorial
Copyright:	Paul Davies Pty Ltd
Image by:	Paul Davies Pty Ltd
Image Date:	8/05/2006
Image Number:	
Image Path:	
Image File:	2260075b3.jpg
Thumb Nail Path:	
Thumb Nail File:	2260075t3.jpg

	State Heritage Inventory	
Date: 11/04/2017	Full Report with Images	Page 6

This reportives produced using the Heritage Database Software provided by the Heritage Branch, NSO Department of Ranning.

F	Penrith Heritage Inventory	SHI Number 2260075
	State Heritage Inventory	Study Number EP-22
ite m Na m	: War Memorial- Emu Park	
Locatio	🛛 Great Western Highway,Park & Lawson S	treets, Emu Plain

ima ge/s :





 State Heritage Inventory

 Date: 11/04/2017
 Full Report with Images
 Page 7

This reportions produced using the Heritage Database Software provided by the Heritage Branch, NSO Departmento f Planning.

Melrose Hall

Pe	State Heritage I	ge Inventory			SHI Number 2260073 Study Number EP-20
Item Name:	Melrose Hall		_		
Location:	169 Great West	ern Highway, Emu	Plain	s [Penrith]	
Address:	169 Great Western High	way DUAP	Region:	Sydney West	
Suburb / Nearest Town:	Emu Plains 2750	Historic	region:	Sydney	
Local Govt Area:	Penrith		Parish:		
State:	NSW		County:	Cumberland	
Address:	Western corner Park Av	enue DUAP	Region:	Sydney West	
Suburb / Nearest Town:	Emu Plains 2750	Historic	region:	Sydney	
Local Govt Area:	Penrith		Parish:	en nu (108-271)	
State:	NSW		County:		
Other/Former Names:					
Area/Group/Complex:				Group ID	
Aboriginal Area:					
Curtilage/Boundary:					
Item Type:	Built	Group: Community Faciliti	ies Cat	egory: Hall Publ	ic
Owner:	Conservation & Land Ma	anagement			
Admin Codes:	39611	Code 2:		Code 3: Curren	t LEP Item
Current Use:	Community hall				
Former Uses:					
Assessed Significance:	Local	Endorse	ed Signif	icance:	
Statement of Significance:		ling is significant in Emu Plain mmunity uses with the park r			
Historical Notes or Provenance:	constructed by Mr Huor	pened on 21 December 1934 of Lawson to the design of M meet by government relief fu	lessrs. N		
Themes:	National Theme	State Theme	Local	Theme	
	8. Culture	Social institutions	Munio	cipal government	
5	Metcalf and W. Green				
Maker / Builder:					
Year Started		Heritage Inventory	Circa:	No	
ate: 28/06/2016		Report with Images			Page 1

itage Inventory Hall Western Highway, Emu Plains [Penrith] Tour compress. mmunity hall on the Great Western Highway at the eastern end of red brick façade of the building is dated '1934' and named 'The N simple front façade is an example of the Inter War period characte design and rendered string courses and window label moulds. Th central entry porch with a flat roof. The side elevations have brick re simply detailed. Original timber framed sashed window are es ortions of the building. Additions to the side of the building have a . The roof over the main hall is gabled, has exposed eaves, and etal. The external walls are finished in a speckled thick paint. Th gular shaped reserve excised from Emu Park, and the building is re is public car parking space to the rear and side, while one side Located adjacent a bend in the alignment of the Great Western I ninent townscape element.	Melrose' in erised by the front c dant at the duminium is sheeted e building s orientated e has a row
Western Highway, Emu Plains [Penrith] munity hall on the Great Western Highway at the eastern end of red brick façade of the building is dated '1934' and named 'The M simple front façade is an example of the Inter War period characte design and rendered string courses and window label moulds. Th central entry porch with a flat roof. The side elevations have brick are simply detailed. Original timber framed sashed window are ex- vitions of the building. Additions to the side of the building have a . The roof over the main hall is gabled, has exposed eaves, and tal. The external walls are finished in a speckled thick paint. Th ngular shaped reserve excised form Emu Park, and the building is are is public car parking space to the rear and side, while one side Located adjacent a bend in the alignment of the Great Western I	Melrose' in erised by the front c dant at the duminium is sheeted e building s orientated e has a row
mmunity hall on the Great Western Highway at the eastern end or orred brick façade of the building is dated '1934' and named 'The A simple front façade is an example of the Inter War period characte design and rendered string courses and window label moulds. The rentral entry porch with a flat roof. The side elevations have brick re simply detailed. Original timber framed sashed window are ex- vitions of the building. Additions to the side of the building have a . The roof over the main hall is gabled, has exposed eaves, and tal. The external walls are finished in a speckled thick paint. Th igular shaped reserve excised from Emu Park, and the building is are is public care parking space to the rear and side, while one side Located adjacent a bend in the alignment of the Great Western I	Melrose' in erised by the front c dant at the duminium is sheeted e building s orientated e has a row
mmunity hail on the Great Western Highway at the eastern end of ared brick façade of the building is dated '1934' and named 'The M simple front façade is an example of the Inter War period charact design and rendered string courses and window label moulds. Th central entry porch with a flat roof. The side elevations have brick are simply detailed. Original timber framed sashed window are ex vitions of the building. Additions to the side of the building have a . The roof over the main hall is gabled, has exposed eaves, and tal. The external walls are finished in a speckled thick paint. Th ingular shaped reserve excised from Emu Park, and the building is are is public car parking space to the rear and side, while one side Located adjacent a bend in the alignment of the Great Western I	Melrose' in erised by the front c dant at the duminium is sheeted e building s orientated e has a row
ared brick façade of the building is dated '1934' and named 'The N simple front façade is an example of the Inter War period characte design and rendered string courses and window label moulds. Th central entry porch with a flat roof. The side elevations have brick re simply detailed. Original timber framed sashed window are es ortions of the building. Additions to the side of the building have a . The roof over the main hall is gabled, has exposed eaves, and etal. The external walls are finished in a speckled thick paint. Th rigular shaped reserve excised from Emu Park, and the building is are is public car parking space to the rear and side, while one side Located adjacent a bend in the alignment of the Great Western I	Melrose' in erised by the front c dant at the duminium is sheeted e building s orientated e has a row
a community hall demonstrates an important phase in the develop ces in the area.	oment of
e building is an example of Inter-war period architecture set agair of Emu Park.	ist the
es to function for community uses.	
inique in the Emu Plains locality for its historic and continuing con	nmunity
ity hall, the scale and façade detailing of the building is represent semi-rural council structures erected around 1930.	ative of
Title Numbe EP-20	r Year
d. Penrith Heritage Study Review EP20	2005
	Page 2
5	EP-20

Pe		leritage leritage Inve		tory		SHI Number 2260073 Study Numbe EP-20
Item Name:	Melros	e Hall				
Location:	169 Grea	at Western	Highwa	y, Emu Pl	ains [Penrith	1
Parcels:	Parcel Code	LotNumber	Section	Plan Code	Plan Number	
		7040		DP	751662	
Latitude:				1	Longitude:	
Location validity:				Spatial	Accuracy:	
Map Name:				1	Map Scale:	
AMG Zone:			Easting:		Northing:	
Listings:	Name:			Title:	Number:	Date:
	Penrith Local Er	nvironmental Plan 1	991			
	Local Environme	ental Plan		Melrose Hall	EP-20	20/12/1991
	Heritage study				2260073	1/11/2007
	Heritage study			Melrose Hall	EP-20	4/01/1987
Built Form:						
Allotment and Setback:						
Height:						
Fences:						
Driveways and Garages:						
Building Materials:						
Data Entry:	Date First En	tered: 15/12/1999	Date	Updated: 28/11/2	007 Stat	us: Partial

	State Heritage Inventory	
Date: 28/06/2016	Full Report with Images	Page 3
Date: 28/06/2016	Full Report with Images	Pag

Pe	enrith Heritage Inventory State Heritage Inventory	SHI Number 2260073 Study Number EP-20
ltem Name:	Melrose Hall	
Location:	169 Great Western Highway, Emu Plains	Penrith]

lmage/s:



Caption:	Melrose Hall front elevation
Copyright:	Paul Davies Pty Ltd
Image by:	Paul Davies Pty Ltd
Image Date:	7/11/2004
Image Number:	
Image Path:	
Image File :	2260073d.jpg
Thumb Nail Path:	
Thumb Nail File:	

	State Heritage Inventory	
Date: 28/06/2016	Full Report with Images	Page 4

This report was produced using the Heritage Database Software provided by the Heritage Branch, NSU Department of Ranning.

Pe	Penrith Heritage Inventory State Heritage Inventory	
Item Name:	Melrose Hall	
Location:	169 Great Western Highway, Emu Plains [Penrith]

Image/s:



Caption:	Melrose Hall rear elevation
Copyright:	Paul Davies Pty Ltd
Image by:	Paul Davies Pty Ltd
Image Date:	7/11/2004
Image Number:	
Image Path:	
Image File :	2260073a.jpg
Thumb Nail Path:	
Thumb Nail File:	

	State Heritage Inventory	
Date: 28/06/2016	Full Report with Images	Page 5

This reportives produced using the Heritage Database Software provided by the Heritage Branch, NSU Department of Ranning.

Penrith Heritage Inventory State Heritage Inventory		SHI Number 2260073 Study Number EP-20
ltem Name:	Melrose Hall	
Location:	169 Great Western Highway, Emu Plains	[Penrith]

Image/s:

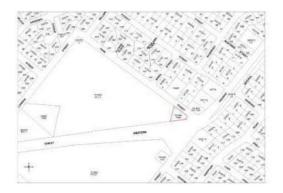


	State Heritage Inventory	
D ate: 28/06/2016	Full Report with Images	Page 6

This reportions produced using the Heritage Database Software provided by the Heritage Branch, NSU Department of Planning.

Pe	Penrith Heritage Inventory	
	State Heritage Inventory	Study Number EP-20
kem Name:	Meirose Hall	
Location:	169 Great Western Highway, Emu Plains [Penrith]

image*ls* :



Caption: Melrose Hall Homestead Copyright: Paul Davies Pty Ltd Image Date: 19/07/2006 Image Number: M1/1 Image Path: Image File: 2260073b1.jpg Thumb Nail Path: Thumb Nail File: 2260073t1.jpg

 State Heritage Inventory

 Date: 28/06/2016
 Full Report with Images
 Page 7

This reportives produced using the Henitige Debbase Software provided by the Henitige Branch, NSCI Departmento f Planning.